

Snow Policies and Procedures 2018

Tom Henry, Mayor

INTRODUCTION

The City of Fort Wayne has recognized the need to annually review the methods and materials necessary to meet the goal of providing for the safe and efficient removal of snow and control of ice on public streets. The following procedural manual outlines the responsibilities within the Division of Public Works as well as other partnering agencies required to accomplish this goal.

The City is responsible for over 950 miles of arterial and secondary snow routes. There are several factors that can have dramatic effects on the response time of City crews in salting and plowing streets and hauling snow, especially when these factors are combined. They include air temperature, pavement temperature, type of precipitation (freezing rain, sleet, or snow), wind speed and direction, time of day, and expected duration of the storm event.

Whenever there is a danger of icy or snowy conditions on City roadways, the Street Department will monitor conditions and respond accordingly. When snow or ice begins accumulating on the streets, plowing and/or salting operations will commence.

Fort Wayne is divided into 16 snow routes with each route assigned a minimum of two trucks. Streets in each route are prioritized as one (arterial streets) two (collectors and PTC bus routes), or three (residential). Priority one streets are the first streets to receive plowing and salting. Whenever the priority one streets are deemed safe for travel during or after a snowfall, the City's plow trucks begin operations on the priority two streets. After these streets are completed, trucks will move to residential streets if there is an accumulation of inches or more of snow. If during plowing operations on priority two or three streets it begins to snow again and priority one streets become slippery, trucks will be dispatched back to these streets as needed.

Although no snow event is exactly the same, as a rule of thumb it usually takes 10-12 hours AFTER the snow stops falling to plow and salt priority one and two streets. Residential streets generally take 48 hours to plow, assuming we can stay at it and do not have to move back to priority one or two streets.

Subject to the weather conditions at the time and once operations have begun, the City will attempt to accomplish the following objectives in an effort to meet the overall goal of providing for the safe and efficient removal of snow and control of ice on public streets:

Plowing Operations During a Snow Alert

- 1. Arterial snow routes completed in 12 hours.
- 2. Collector and residential streets completed within 48 hours (if a snow alert has been issued, and City crews plow all streets).

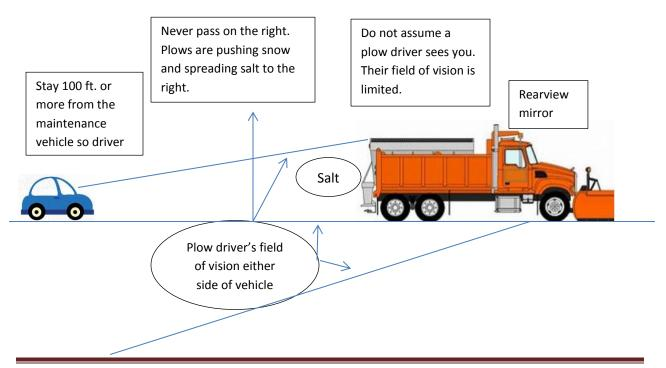
Salting Operations

- 1. Arterial Snow Routes completed in 12 hours.
- 2. Secondary Snow Routes subsequently completed in four hours.
- 3. Residential streets completed as conditions warrant.

This document will serve primarily as a guide for supervisors, equipment operators, and various management staff within the City of Fort Wayne who are involved in the snow removal process. However, it will also provide readers with an understanding of how the City manages snow removal.

SAFETY TIPS

- Trucks are plowing snow and spreading salt. Stay back from the vehicle 100 feet to avoid problems.
- Plow trucks often have to back up. There are blind spots in the mirrors. For your safety, do not pull up directly behind them. They may not be able to see you.
- When cleaning driveways or parking lots, do not put snow in the street. This can cause problems for other motorists.
- Plow trucks generally push snow to the passenger side of the truck (right side when looking at it from the rear). Never attempt to pass a truck on the right since there can be much more snow on that side of the vehicle.



SCHEDULES

Snow season work schedules will be established as follows:

Schedule	Shifts	Number of Employees
Normal Daily Schedule	Day Shift: 7:00 AM – 3:00 PM	80 Employees
	Night Shift: 11:00 PM – 7:00 AM	24 Employees
Snow Schedule	Day Shift: 7:00 AM – 7:00 PM	80 Employees
	Night Shift: 7:00 PM – 7:00 AM	24 Employees

Due to the nature of snow and ice control activities, management will change schedules as needed to complete salting or plowing activities. When this occurs, the most possible advance notice will be given.

TRAINING

Prior to the start of the snow season, the Street department Supervisors will conduct-training activities for all personnel that will be involved in the snow control activities. The training will consist of classroom training and hands-on equipment training, including the operation of salters, snow plows, front-end loaders, and the snow-loading machine. A "dry run" will be conducted for inexperienced drivers, which will consist of driving the routes to familiarize the drivers with any obstructions they may encounter.

WEATHER MONITORING

Street department supervisors, with the use of the Data Transmission Network (DTN) and the National Weather Service daily forecast, will monitor weather conditions. In addition, consultation with local weather forecasters will be conducted to further enhance our weather information.

MATERIALS USED

The following products will be used during an event depending on pavement temperature, air temperature, and amount of precipitation.

- 1. Straight salt
- 2. A mixture of salt pre-wetted with liquid CaCI² This mixture will be utilized on snow routes until temperatures or precipitation causes the material to become ineffective (15°F).
- 3. Brine Liquid brine or a liquid brine mixture depending on the temperature. We are able to Pre Treat our local streets up to 3 days prior to an event. We are able to produce 5000 gallons per hour and store 41,000 gallons.

SALTING OPERATIONS

The priority system for salting operations is as follows:

- 1. Arterial Streets (including perimeter streets around public and private schools during weekdays)
- 2. Collector Streets
- 3. Areas where traction problems are causing hazardous driving conditions, such as hills, curves, etc.

Once operations have begun, salting will continue until the selected streets have traction restored. Depending on the weather conditions, arterial and collector streets may receive multiple applications, along with other hazardous intersections or street inclines.

Salt domes are located at the Street department main office, 1701 S. Lafayette, and the north transportation garage, 7606 Young Road.

PLOWING OPERATIONS

Plowing operations may begin when snow starts to accumulate. Vehicles will have plows or other equipment mounted in advance. If Emergency Snow Routes are to be cleared, the Street Department will notify the public through a news release to the media. Secondary Snow Routes may be plowed, depending on conditions.

When a Snow Alert is issued, the priority system for plowing operations is as follows:

- 1. Priority One Arterial Streets
- 2. Priority Two Collector Streets and streets around schools
- 3. Priority Three Residential Streets

After the issuance of a Snow Alert, plowing on Snow Routes will be continuous until snow ceases to fall. Streets will be plowed curb-to-curb.

BRIDGES


Bridges will be inspected each morning for frost or slippery conditions. Monitoring will be done by the early shift. If frost is present, salt will be spread to increase traction.

CUL-DE-

There are over 750 cul-de-sacs in Fort Wayne. A majority of these are publicly maintained, and therefore, need to be addressed in this manual. The City incurs proportionally more time and costs clearing snow from cul-de-sacs than on typical "uninterrupted" stretch of City streets.

In an effort to become more efficient crews will, when feasible, use the following standard in plowing snow in cul-de-sacs:

- 1. One full pass will be made around the perimeter of the cul-de-sac with a snowplow, pushing the snow to the center of the cul-de-sac, and thus, creating a pile.
- 2. As time allows, the snow will be plowed out of the center of the cul-de-sac and dispersed to the sides of the street.

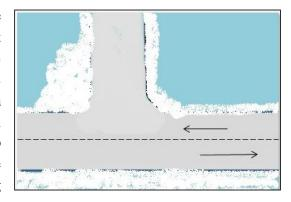


Some cul-de-sacs wither have a very short throat or may develop unusually heavy and uneven drifts; therefore, it may not always be possible for crews to employ this procedure. Additionally, if snow accumulations become too deep, the City may haul snow with the use of a front-end loader from selected cul-de-sacs.

RESIDENTIAL DRIVEWAYS

One of the most frequent and disliked results in removal of snow from public streets is snow being deposited in residential driveways during plowing operations. As plows travel along streets, the snow accumulated on the plow blade has n o place to go but on the adjacent street boulevards and in driveways.

Snowplow operators make every attempt to minimize the amount of snow deposited in driveways, but the amount can still be significant. The more snow that has fallen, the greater the problem will be. One way residents can help is to pile snow they have shoveled from their driveways on the right side facing the street, in lieu of placing it on both sides at the end of the driveways. Doing this will help snowplow drivers avoid carrying piles from the other side back across driveways. Based on priorities and staffing levels, City personnel do not provide driveway cleaning.



NEIGHBORHOODS PLOWED

2018 Neighborhood Association - Plowed			
Association Name	Route #	City, Contractor, Both	
Academie	1	Contractor	
Adale Acres	1	City	
Auburn Farms	1	City	
Beckett's Run	1	Both	
Burning Tree	1	Contractor	
Carrol Estates	1	Contractor	
Cook & Lima (NE corner)	1	City	
Dau's Suburban	1	City	
Eagle Lake	1	Contractor	
Effie Dr	1	City	
Eldorado Hills	1	Contractor	
Hampton Village	1	Contractor	
Hearthstone	1	Contractor	
Hickory Glen	1	Contractor	
Lacabreah	1	Contractor	
Lake Pointe Villas	1	Contractor	
Laurel Ridge	1	Contractor	
Lima Meadows	1	City	
Lima Valley - we have plowed in the past	1	Both	
Limberlost Acres	1	Contractor	
Lincoln Village	1	Contractor	
Longwood	1	City	
Manor Park	1	Contractor	
Mardego Hills	1	Contractor-new	
Miller Ridge	1	Contractor	
Millstone	1	Contractor	
Northwest Lima Woods	1	City	
Northwest Passage	1	Contractor	
Oak Glen	1	Contractor	
Oakmont	1	Contractor	
Pine Valley	1	Contractor-new	
Seven Oaks	1	Contractor	
Shadyhurst	1	Contractor	
The Rapids	1	Contractor	
Valley Place	1	Contractor	
Villas of Lacabreah	1	Contractor	
Wallen - partial	1	City	

Wallen Chase	1	Contractor
Watersworlde	1	Contractor
Wheatridge Community - occasional contractor	1	Both
Wind Drift	1	Contractor
Windmill Ridge	1	Contractor
Windsor Woods	1	Contractor
Woodland Lake	1	Contractor
Civic	2	City
Crestwood Colony	2	City
Edgewood Park	2	City
Golfview Dr	2	City
Lincolndale	2	City
Ludwig Park	2	City
North Sherwood Terrace	2	City
Northbrook	2	City
Northcrest	2	City
Orchardwood	2	City
Silver Maples	2	City
Skyview Lane	2	City
Springwood	2	City
Steeple Chase	2	City
Stonefield	2	Contractor
Summerfield	2	City
Brandonwood	3	City
Bridlewood	3	City
Brookside Estates	3	City
Chandler's Landing	3	Contractor
Cherry Hill	3	Contractor
Colonial Park	3	Contractor
Concord Hills	3	City
Concordia Gardens	3	City
Eldorado Hills	3	City
Greenfield	3	City
Greenview	3	City
Hillsboro	3	Contractor
Hunter's Point	3	Contractor
Jonathon Oaks	3	Contractor
Lexington Heights	3	Contractor
Mystic Woods	3	Contractor
North Pointe Woods	3	Contractor
Old Brook Farm	3	City

Parkview	3	City
River Cove	3	Contractor
Riverbend Woods	3	City
Sawmill Woods	3	City
Shoaff Park River Estates	3	Contractor
Stillwater	3	Contractor
Sunnybrook Acres	3	City
Tanbark Trails	3	City
Tartan's Glen	3	Contractor
Waterford	3	Contractor
Wedgewood Place	3	Contractor
Brookwood Civic	4	City
Butler Rd	4	City
Cedar Ridge	4	City
Five Points	4	City
Harris Meadows	4	City
Harris Rd	4	City
Irvington Park	4	City
Lincoln Park	4	City
Log Cabin Park	4	City
North Franke Park	4	City
Park Place Condos	4	City
Westwood Valley North	4	City
Arlington Heights	5	City
Arlington Park	5	City
Auers Subdivision	5	City
Blum	5	City
Bohde Grove	5	City
Canterbury Green	5	City
Chandler's Landing	5	City
Creekwood	5	City
Eastgate	5	City
Golden Acres	5	City
Green Tree	5	City
Imperial Gardens	5	City
Imperial Gardens Extended	5	City
Maplewood Terrace & Downs	5	City
Mill Ridge	5	City
Papermill Bluffs	5	City
Pine-view Farms	5	City
Royal Oaks	5	City

Somerset Acres	5	City
Springfield	5	City
Sunny Meadows	5	City
Sunset	5	City
Tamarak	5	City
Woodlands of Riverside	5	City
Wyndemere	5	City
Bass Leesburg Civic	6	City
Bloomingdale	6	City
Fall Creek - sometimes it gets plowed	6	City
Hamilton	6	City
Highland Park Forest	6	City
North Highlands	6	City
North Triangle	6	City
Spy Run	6	City
Tower Heights	6	City
Westwood Valley	6	City
Brentwood Park	7	City
Forest Park Blvd	7	City
Frances Slocum	7	City
Kirkwood Park	7	City
Maysville Heights	7	City
Northside	7	City
Audubon Park	8	City
Bellshire	8	City
Berkshire Village	8	City
Blackhawk Forest	8	City
Brentwood Park	8	City
Bullerman Park Forest	8	City
Cambridge Oaks	8	City
Camelot Community	8	City
Casa Grande Place	8	City
Countrybrook Neighbors	8	City
Countryside	8	City
Glenwood Park	8	City
Hacienda Village	8	City
Maplewood Gardens	8	City
Oakhurst	8	City
Park State East	8	City
Ranchwood	8	City
Stillwood	8	City

Summit Ridge	8	City
The Hollows	8	City
Trotter's Chase	8	City
Walden	8	City
Willshire Estates	8	City
Windswept	8	City
Briargate	9	City
Caribe Colony	9	City
Kensington Downs	9	City
Kern Valley Meadows	9	City
Kingston Park	9	City
Knolls	9	City
Lake Forest	9	City
Lake Forest Extended	9	City
Lofton Woods	9	City
Monarch Park	9	City
Newfield	9	City
Statewood Park	9	City
Valley Park Forest	9	City
Avalon	10	City
Avalon Place	10	City
Broadview Terrace	10	City
Indian Village	10	City
Lakeshore Community	10	City
Popular Ridge	10	City
Westfield	10	City
Wildwood Park	10	City
Winchester Road Improvement	10	City
Winterset	10	City
Columbia Avenue	11	City
East Central	11	City
Lake Avenue	11	City
Maumee Terrace	11	City
West Central	11	City
Chapel Oaks	12	City
Eastside Community	12	City
Greater McMillen Park	12	City
Hanna-Creighton	12	City
Harvester Community	12	City
McCormick Place Tenants	12	City
Memorial Park	12	City

Oxford	12	City
Pontiac Place	12	City
Rolling Rose	12	City
Rudisill Plaza	12	City
Ardmore Knolls	13	City
Belle Vista	13	City
Elmhurst	13	City
Interurban Acres	13	City
Old Trail	13	City
Southeast Waynedale	13	City
Southwest Waynedale	13	City
Waynedale	13	City
Westwood Fairway	13	City
Broad River	14	City
Creighton Homes	14	City
Fairfield	14	City
Hoagland-Masterson	14	City
Illsley Place	14	City
La Rez	14	City
Michigan Avenue	14	City
Oakdale	14	City
Popular	14	City
South Wayne	14	City
West Rudisill	14	City
Williams Park	14	City
Williams-Woodland Park	14	City
Fairfield Terrace/Bellmont	15	City
Fairmount	15	City
Foster Park	15	City
Harrison Hill	15	City
Hillcrest	15	City
Lafayette Place	15	City
Lincolnshire	15	City
Morningside Terrace	15	City
Sherwood to Pettit	15	City
South Calhoun	15	City
Southwood Park	15	City
Westchester	15	City
Woodhurst	15	City
Woodhurst Condos	15	City
Anthony Wayne	16	City

Branning Hills	16	City
Casselwood Terrace	16	City
Centennial Park	16	City
Colonial Heritage	16	City
Crown Colony	16	City
Eastland Gardens	16	City
Hickory Grove	16	City
Hoevelwood	16	City
McKinnie Senate	16	City
Mount Vernon Park	16	City
Oakland Park	16	City
Pettit-Rudisill	16	City
South Suburban	16	City
Southtown Meadows	16	City
Southwick Village	16	City
Suburban Heights	16	City
Tall Oaks	16	City
Trier Ridge Park Phase I	16	City
Trier Ridge Park Phase II	16	City
Victoria Park	16	City
Village Green	16	City
Village Woods	16	City
Breconshire	17	City
Brierwood Hills	17	City
Reckeweg	17	City
Springmill Woods	17	City
Wilmarbee	17	City
Aboite Lake Estates	18	City
Aboite Meadows	18	City
Aspen Village	18	City
Bittersweet Lakes	18	City
Brierwood Hills	18	City
Burnham Woods of Coventry	18	City
Copper Hill	18	City
Covington Chase	18	City
Covington Estates	18	City
Covington Hollow	18	City
Covington Pines	18	City
Covington Place	18	City
Dells of Bittersweet	18	City
Eagle Creek	18	City

Emerald Lakes	18	City
Forest Ridge Estates	18	City
Glens of Bittersweet	18	City
Glens of Liberty Mills	18	City
Haverhill	18	City
Homestead Hills	18	City
Jenn Ridge	18	City
Kekionga Shores	18	City
Liberty Corners	18	City
Oakbourgh	18	City
Parkway Hills	18	City
Rolling Hills	18	City
Saratoga Park	18	City
Sheffield Woods	18	City
Shores of Oakbourgh	18	City
The Coves of Westlakes	18	City
The Homesteads	18	City
The Lakes of Liberty Mills	18	City
The North Shores of Coventry-Coventry Lane	18	City
The shores of Coventry-Coventry Lane	18	City
Westlakes	18	City
Winterfield	18	City
Woodlands of Liberty Mills	18	City

MAIL DELIVERY

City snow operators make every effort to remove snow as close to the curb as practical and to provide access to mailboxes for postal carriers. However, it is not always possible to provide ideal conditions and not damage mailboxes with the size and type of equipment the City operates. Therefore, the final cleaning adjacent to mailboxes is the responsibility of each resident.

STORM PREPAREDNESS and EMPLOYEE STATUS

The success of the overall operation is based on the availability of appropriate staff, preceding and during snow removal activities. Between the months of October and April, Fort Wayne is subject to rapidly changing weather patterns. Because severe winter storms may occur during these months, management may alter the work schedules of employees as conditions dictate. Management will make every attempt to notify employees of the possibility of anticipated storms. With advance warning, it is the employee's responsibility to make arrangements to be

available as needed for snow removal. When storms are imminent or forecasted, employees should exercise proper judgement off duty, so they will not jeopardize their availability during critical periods.

ACCIDENTS and PROPERTY DAMAGE

Snowplowing and ice control operations can result in property damage, particularly during blizzard conditions or during nighttime snow plowing. Incidents involving contact between City equipment and private property typically occurs within the public street right-of-way, which commonly extends beyond the adjoining sidewalk. The intent of the right-of-way is to provide for snow storage, utilities, sidewalks, and other City uses.

All accidents involving City vehicles (regardless of damage amount) must be promptly reported to an on-duty supervisor. The supervisor is to report the accident immediately to Risk Management with the City (Citizens Square, Ste 470). If an accident involves another vehicle or if significant private property damage has occurred, the Fort Wayne Police Department must also be notified in order to complete an accident investigation. The equipment operator must remain at the scene of the accident and provide any requested information or assistance until they are dismissed. It should also be noted that commercial vehicle drivers will be subject to post-accident drug and alcohol testing.

Homeowners are permitted to place some improvements, such as mailboxes, within the right-of-way. In the event of damage to private property during snow removal efforts, the property owner shall file a claim with the Risk Management department (Citizens Square, Ste 470). The damage will then be investigated to determine if any damage is the responsibility of the City. The City accepts responsibility for mailboxes, which are allowed to be placed in the road right-of-way, if the damage is caused by being struck by a plow blade or other piece of equipment. Mailboxes should be constructed solidly enough to withstand the force of snow rolling off a plow.

Damage resulting from snow is the responsibility of the resident. The City will repair or replace mailboxes in those instances where the City is responsible for the dmage. Damage to fences, trees, or other structures will be repaired or replaced by the City if they are on private property. Lawns that are physically damaged by City plows or motor graders will be repaired by top dressing and seeding.

Private property (other than motor vehicle) which may have been damaged as a result of operations must be reported as soon as possible. Damage to items such as mailboxes, sod, sprinkler heads, trees etc., should be called in to the appropriate radio number or a supervisor. Include any necessary information such as the street address, description of area, item, and damage. If an equipment operator is approached by a private property owner regarding damage to private property, the employee shall immediately notify the on-duty supervisor.

SALT BARRELS

Various homeowners' associations have chosen to place salt barrels in their neighborhoods for use on city street intersections, cross walks, and other public right-of-ways that may become hazardous during slippery conditions. While it is still the responsibility of the neighborhood to supply the salt barrels and stands, the Street Department will fill the barrels with salt as needed. Salt barrels are not placed with the intention of being a free supply of salt for people to take home for private use.

To prevent confusion, the City requires that requests for filling of salt barrels be submitted by the neighborhood association president or a representative. Requests will need to be approved by the Street Department. Neighborhood associations should submit a written request, signed by the association representatives, to the Street Department **before** barrels are placed. When these representatives call our office, we will mail or fax the form necessary to apply for salt barrel service. The form can also be found online on the City website.

<u>www.cityoffortwayne.org/publicworks/street-department/salt-barrels.html</u>. The completed request can be mailed or faxed to the Street department, which will then make an onsite inspection to determine if placement is justified. Once inspection is completed, representatives will be contacted as to the status of their requests.

SALT BARREL LOCATIONS

Salt Barrels NORTH			
LOCATION	ADDRESS	PLACEMENT	ROUTE #
Fire Station 4	Lahmeyer Road 4130		0
Fire Station 6	Coliseum Blvd. W 1500		0
Fire Station 8	Rothman Road 6035		0
Fire Station 10	Anthony Blvd. N 3200		0
Fire Station 13	Clinton Street N 6727		0
Fire Station 14	Reed Road 3400		0
Fire Station 15	Northland Blvd. 1415		0
Fire Station 16	Coldwater Road 11330		0
Beckett's Run	Beckett's Ridge Lane and Auburn Rd		1
Bridgewater	Bridgewater & Cook		1
Bridgewater	Bridgewater & Valdosta		1
Eagle Lake	Badiac Rd & Estero Rd		1
Eagle Lake	Lone Eagle Way and E. Dupont Rd.		1
Fallen Timbers	Choctaw Pass and Coldwater Rd	Entrance	1
Falls of Keefer	Deer Lodge Pl & Nettlecreek Dr	NW corner	1
Creek			
Falls of Keefer	Falconview Pl & Summer Chase Rd	NW corner	1
Creek			

		1	
Falls of Keefer Creek	Glenbar Dr & Oakville Rd	NW corner	1
Falls of Keefer	Glenbar Dr & Wisteria Pl	West side	1
Creek	Gienbai Di & Wisteria II	vvest side	1
Falls of Keefer	Leatherwood & Nettlecreek	NE corner	1
Creek	Leatherwood & Netthecreek	NE corner	1
Falls of Keefer	Lima Rd & Oakville Rd	SW corner	1
Creek	Lina Ku & Oakvine Ku	Sw corner	1
Falls of Keefer	Millstone Dr & Sweet Cider Rd		1
Creek	Willistolle Dr & Sweet Cluer Ru		1
Falls of Keefer	Still Hollow Run & Sweet Cider Rd		1
Creek	Still Hollow Kull & Sweet Cluel Ku		1
Falls of Keefer	Summer Chase Rd & Pointwood Rd	SW corner	1
Creek	Summer Chase Ru & Funtwood Ru	S VV COTTIET	1
Falls of Keefer	Summer Chase Rd & Sweet Cider Rd	NW corner	1
Creek	Summer Chase Ru & Sweet Cluer Ru	14 VV COLLIE	1
Falls of Keefer	Summer Chase Rd & York Ridge		1
Creek	Summer Chase Ru & Tork Ridge		1
Hampton North	Chesterton Trail & Comfort Court	NE corner	1
Hampton North	Chesterton Trail & Norwich Court	SE corner	1
Hampton North	Chesterton Trail & Olmston Drive	SW&SE	1
Hampton North	Chesterton Tran & Omiston Drive	corner	1
Hampton North	Chesterton Trail & Wembly Court	SE corner	1
Hearthstone	Hunters Knoll Run & Fox Orchard Run	NW corner	1
Village	Hunters Khon Kun & Fox Orchard Kun	14 VV COLLIE	1
Hearthstone	Hunters Knoll Run on the curve S of creek		1
Village	Hunters Knon Kun on the curve 5 of creek		•
Hearthstone	Wallen Rd & Hunters Knoll Run	SE corner	1
Village	YVIIION IXII CO TIMINOTO IXIII		_
LaCabreah	Entrace to LaCabreah		1
LaCabreah	LaCabreah & Cabriolet & Landeau Run		1
Lima Meadow	Billy Dr Meadow Run	SE corner	1
Lima Meadow	Lima Rd & Billy Drive	SE corner	1
Lima Valley	Hwy 3 @ entrance to Lima Valley	SE corner	1
Emia vanej	Addition		_
Lincoln Village	E. Cook Rd and Stonewall Run	main entrance	1
Lincoln Village	Medicine Bow Run and Big Horn Place		1
Lincoln Village	Newberry and Stand Ridge Run	n. entrance	1
Lincoln Village	Standridge Run and South Fork Pass		1
Lincoln Village	Stonewall Run and Bunkerhill Place		1
Lincoln Village	Valdosta and Cha Cha Pita Pass		1
Lincoln Village	Valdosta and Landsford	w. entrance	1
Lincoln Village	Valdosta and Medicine Bow Run	,,, chici unicc	1
Longwood	Auburn Drive & Westmore Drive		1
Longwood	Longwood Drive & Dupont Rd		1
Lungwuuu	Longwood Dilve & Dupont Ku		1

Manor Park	Wallen Rd & Sakaden	NW corner	1
Manor Park	Walllen Rd & Manor Drive	NW corner	1
Mardego Hills	Marcelle Drive & Coldwater Rd		1
Mardego Hills	Mardego Parkway & Coldwater Rd		1
Millstone Village	Northland Blvd. & Oak Bay Run		1
Millstone Village	Wallen Rd & Medallion Run		1
Newberry Assoc	Newberry Dr and Wallen Rd (barrel in		1
	front of 8836 Newberry)		_
Newberry Assoc	Newberry Drive and Crowder Ct	NE corner	1
Northwest Lima	Coree Drive		1
Woods			
Northwest Lima	Graham Dr		1
Woods			
Northwest Lima	Klug Drive		1
Woods			
Northwest Lima	Lima Lane		1
Woods			
Northwest Lima	Wayside Dr		1
Woods			
Oak Glenn	Bluefield & Bethel Roads	N of Entrance	1
Oak Glenn	Bluefield and Knollton Run	NW corner	1
Oak Glenn	Cherry Creek Rd & W. Dupont Rd		1
Oak Glenn	Ginko Cove & Knollton Run	South side	1
Oakmont	Dupont Rd & Oaktrail Rd	NW corner	1
Rapids of Keefer	Broken Oak & Sweet Cider		1
Creek			
Rapids of Keefer	Main entrance @ State Rd 3S and Broken		1
Creek	Oak		
Rapids of Keefer	Sweet Cider & Still Hollow		1
Creek			
Saddlebrook	Beaulieu Place and Bremen Way		1
Saddlebrook	Eventer Trail and W. Wallen Rd		1
Salvation Army	710 E. Dupont Rd.		1
Seven Oaks	Dupont Rd & Cheery Creek Road		1
Association			
Sutters Cove	Colter Lane and Treeline Cove	NW corner	1
Sutters Cove	Mabry & Madina	SE corner	1
Sutters Cove	Madina Pkwy & Colter Lane	SE corner	1
Sutters Cove	Till Rd. & Madina Pkwy	e/o of road	1
Villas of	LaCabreah Land and Foxberry Lake Run	SW Corner	1
LaCabreah			
Villas of	LaCabreah Lane and Dupont Rd	NW corner	1
LaCabreah			
Villas of	Landau Run and LaVista Place	NE corner	1
LaCabreah			

Villias of	W. Dupont Rd & Oaktrail Rd	SE corner	1
Northbrook	AJL Tu-21 0 CaldA DJ		1
Waterswolde	Audubon Trail & Coldwater Rd		
Waterswolde	Bridgewood and Wranger Trail		1
Waterswolde	Coldwater and Audubon		1
Waterswolde	Coldwater Rd and Shadyhurst		1
Waterswolde	Waterswolde Lane & Coldwater Rd		1
Wheatridge	Bridgewater Drive and Cook Road		1
Comm			
Wheatridge	Bridgewater Drive and Valdosta Drive		1
Comm			
Windrift	Windrift Lane and Coldwater Road	all salt	1
Association			
Windsor Woods	Dupont Rd & Radbourne		1
Windsor Woods	Lima Rd & Winnsboro Pass		1
Woodmont	Hickory Tree at Dupont		1
Woodmont	Hickory Tree at Rollingwood		1
Woodmont	Oaktree Rd at Dupont		1
	Auburn Rd and Gillieron Drive		1
	Wallen Rd and Effie Drive		1
Crestwood Colony	Bethany and Bayberry		2
Crestwood Colony	Bittersweet and Tulip Tree		2
Crestwood Colony	Larch and Bittersweet		2
Crestwood Colony	Red Haw and Tulip Tree		2
Elkridge	4603 Golfview Drive	intersection at	2
Assoication		hill	
Elkridge	California Rd and Golfview Drive		2
Assoication			
Ludwig Park	Sharon Dr and Ludwig Rd	SW corner	2
Ludwig Park	Sharon Dr and Washington Ctr Rd	NW corner	2
Salvation Army	6031 W. Lima Road		2
Stratton Rd	Brighton & Stratton Rd	SW corner	2
Brandonwood	St. Joe Center Rd & Brandonwood Lane	NE corner	3
Centerhurst	Inwood & St. Joe Center Rd.		3
Chadwick	Langwood & Maplecrest		3
Chandler's	Drake's Bay Run & St. Joe Center Rd	Entrance	3
Landing	·		
Concord Hill	Billingham & Belle Isle		3
Concord Hill	Sunderland Dr & Rothman		3
Concord Hill	Topsfield & Brookfield		3
Concordia	Beechmont Dr and Parkland		3
Gardens			
Concordia	Garden Park Dr and Bellevue Dr		3
Gardens			

Concordia	Garden Park Dr and Province Dr		3
Gardens			
Concordia	Otsego and Beechmont Dr		3
Gardens			
Concordia	Parkcrest and Deerwood		3
Gardens			
Concordia	Woodbrook Dr and Otsego Dr.		3
Gardens			
Eldrado Hills	Bridlewood DR and Maplecrest Rd	SW corner	3
Eldrado Hills	Bridlewood Dr and Wrangler Trail Dr	SW corner	3
Eldrado Hills	Evard Rd and Del Rio Drive	NW corner	3
Eldrado Hills	Salge Drive & Evard Rd.	NW corner	3
Eldrado Hills	Salge Drive & Mateo Drive	SE corner	3
Eldrado Hills	Salge Drive and Mirando Drive	NE corner	3
Eldrado Hills	Wrangler Trail and Del Rio Drive	SW corner	3
Eldrado Hills	Wrangler Trail Dr and Rothman Rd	SE corner	3
Eldrado	Bridgewood Dr & Maplecrest Rd	SW corner	3
Hills/Bridlewood			
Eldrado	Del Rio Dr and Wrangler Trail	NE corner	3
Hills/Bridlewood			
Eldrado	Evard Rd. & Salge Dr	SW corner	3
Hills/Bridlewood			
Eldrado	Evard Rd. and Del Rio Dr.	SW corner	3
Hills/Bridlewood			
Eldrado	Mateo Dr & Salge Dr	NE corner	3
Hills/Bridlewood			
Eldrado	Mirando & Salge Dr	NE corner	3
Hills/Bridlewood	W. I. T. U.O.D. (I. D.)	GE.	
Eldrado	Wrangler Trail & Rothman Rd.	SE corner	3
Hills/Bridlewood	Wassalan Trail 9. The survey of C4	CW common	3
Eldrado Hills/Bridlewood	Wrangler Trail & Thornwood Ct.	SW corner	3
Fox Chase Condos	Clinton Street (North) & Foxchase Run	island	3
Fox Chase Condos	Corner of 2617 Foxchase Run & Main	Islaliu	3
rox Chase Condos	Drive		3
Hillsboro	Londonderry & Maplecrest	NE corner	3
Hillsboro	Londonderry & Maplecrest Londonderry & Maplecrest	SE corner	3
Hillsboro	Londonderry and Sullivan Ct.	SE corner	3
Hillsboro	Londonderry Lane & Rockingham Dr	SE COLLICI	3
Hillsboro	Londonderry Lane & Saxton Run		3
Hillsboro	Tanbark Lane & Rothman Rd	NE Corner/SE	3
111112001.0	Tanuark Lane & Rumman Ku	Corner	3
Hillsboro	Tankbark Trail and Thamesford	SW Corner	3
Hillsboro	Thamesford Dr & Londonderry Lane	ST. COINCI	3
Jacob's Creek	Clinton St & Jacob's Creek Run	NE corner	3
JACOD S CICCA	CHILDII SI & JACOD S CICCK KUII	1415 COLLIE	J

Run			
Jacob's Creek	Conifer Place & Jacob's Creek Run		3
Run			
Jacob's Creek	Jasmine Place & Jacob's Creek Run		3
Run			
Jacob's Creek	Monaco & Jacob's Creek Run	NW corner	3
Run			
Jacob's Creek	Monaco & Jacob's Creek Run	NW corner	3
Run			
Jacob's Creek	Porteco & Jacob's Creek Run	NW Corner	3
Run			
Jacob's Creek	Riverton Place & Jacob's Creek Run	SE corner	3
Run			
Jacob's Creek	Sageport Place & Jacob's Creek Run	SE corner	3
Run			
Jonathan Oaks	Black Oak & Oak Mill Place	N corner	3
Jonathan Oaks	Curve of Hunterwood Dr/Oakforest		3
	Trail/Oakbridge Place		
Jonathan Oaks	Entrance of Jonathan Oaks		3
Jonathan Oaks	Jonathan Oaks & St. Joe Center Rd	Median	3
Jonathan Oaks	Jonathan Oaks/Oak Forest Trail & Black	NW corner	3
	Oak Blvd		
Jonathan Oaks	Oakforest Trail and Blackoak BLvd		3
Jonathan Oaks	Oakmill Place and Tennyson Place		3
North Pointe	Meadows Pkwy and N. Clinton	SW corner	3
Ridge			
Old Brook Farm	Brookfarm & Old Brook Dr	south corner	3
Old Brook Farm	Red Oak Drive & St. Joe Ctr Rd	west corner	3
Old Brook Farm	Sunbury Ct & Evard Rd.		3
Riverbend Woods	River Ranch Ct & Winding Way		3
Riverbend Woods	St. Joe Rd. and Winding Way Drive		3
Stillwater Place	Meadows Hills Dr., Copper Creek Place,		3
	Runningbrook Lane		
Stillwater Place	St. Joe Center Road & Runningbrook		3
Sunny Meadows	Knollcrest Rd. and North Brookwood		3
Sunny Meadows	St. Joe Ctr Rd & Meadowbrook		3
Tanbark	7817 Ridgeside		3
Tanbark	Meriwood Drive & Rothman		3
Tanbark	Ridgeside Lane & Woodthrush		3
Tanbark	Tanbark Lane & Rothman Rd		3
Wedgewood	6221 Verandah Lane	(near fire	3
Comm		hydrant)	
Wedgewood	Abington Dr 7204		3
Comm			
Wedgewood	St. Joe Center & Gate Tree Lane	NW corner	3

Comm			
	Linda Dr. and Ashland		3
Centinnel	Goshen Rd and Independence Drive		4
Industrial Park	•		
Centinnel	Hillegas Rd and Independence Drive		4
Industrial Park			
Five Points	Mildred & Sherman	NE corner	4
Five Points	Mildred & Wells	NW corner	4
Five Points	Russell & Sherman	NW corner	4
Five Points	Russell & Wells	SW corner	4
Irvington Park	Eastbrook Drive and Irvington Drive	SW corner	4
Irvington Park	Garland Avenue and Irvington Drive	SW corner	4
Lincoln Park	Ethel & Goshen Road		4
N. Franke Park	Hampton Ave & Trick	SW corner	4
N. Franke Park	Kentland & Trick Ave	N corner	4
N. Franke Park	Loch Lochmond & Sherman Blvd.	SW corner	4
N. Franke Park	Louisedale & Sherman	NW corner	4
N. Franke Park	Trick Ave & Sherman	NW corner	4
Salvation Army	2901 N. Clinton St.		4
Westwood North	Midnight Pass & Windrush Dr.		4
Westwood North	Sanderling & Windrush Dr.		4
Westwood North	Sawgrass & Windrush Dr.		4
	Butler & Sprunger Rd.		4
	Turnstone building (behind FF Credit		4
	Union off Clinton)		
Arlington Heights	Lahmeyer & Clubhouse		5
Arlington Park	5521 Litchfield Road (children's		5
	crosswalk)		
Arlington Park	Arlington Park Blvd & Fronteer		5
Arlington Park	Arlington Park Blvd & Roanoke		5
Arlington Park	Arlington Pkwy & Arlington Park Blvd	& Potomac	5
Arlington Park	St. Joe Center & Arlington Parkway		5
	North		
Arlington Park	St. Joe Center & Chiswell Run		5
Arlington Park	Stellhorn Rd & Arlington Parkway South	2 BARRELS	5
Auer Dr	St. Joe & Auer Dr	NE corner	5
Coves of	Treasure Cove and Wheelock		5
Chandler's			
Landing			
Imperial Park	Imperial Park Dr & Stellhorn		5
Swathmore			
Imperial	Harcourt Dr & Imperial Park Dr		5
Swathmore			
Imperial	Hartford & Harcourt		5

C41			
Swathmore	T		
Imperial	Hartford & Imperial Plaza Drive		5
Swathmore	** 1 0 ***		<u> </u>
Imperial	Hartford & Westminster		5
Swathmore			
Imperial	Holbrook & Lahmeyer		5
Swathmore			
Imperial	Imperial Park Drive and Stellhorn		5
Swathmore			
Imperial	Imperial Plaza and Imperial Park Drive		5
Swathmore			
Imperial	Imperial Plaza Drive and Danbury		5
Swathmore			
Imperial	Pariament & Queensbury		5
Swathmore			
Imperial	Parliament & Lahmeyer		5
Swathmore			
Imperial	Queensbury and Imperial Plaza Drive		5
Swathmore			
Imperial	Queensbury and Westminster		5
Swathmore			
Imperial	Westminster & Kingsbury		5
Swathmore			
Imperial	Westminster and Danbury		5
Swathmore	·		
Imperial	Westminster and Imperial Park Drive		5
Swathmore			
Mill Ridge	Mill Ridge & Fox Mill Run		5
Mill Ridge	Wheelock & Mill Ridge		5
Papermill Bluffs	Inland Trail and Frenchman's Crossing	SW Corner	5
Papermill Bluffs	Inland Trail and Rapids Way		5
Papermill Bluffs	St. Joe Ctr & Inland Trail		5
Papermill Bluffs	Whitewater Pass & River Run Trail		5
Royal Oaks	Schmuker & Stellhorn	NE corner	5
Royal Oaks	Stellhorn and Woodway	NW corner	5
Springfield	Clubhouse Dr. and Gatetree	barrel is	5
Shringilein	Ciubilouse Di. allu Galettee	smashed	3
Springfield	Clubhouse Dr. and Lahmeyer Rd	Siliasileu	5
	Gatetree and St. Joe Center Rd		5
Springfield			
Tamarack	Blum & Tamarack	NIE	5
Woodands of	River Run Trail & Inland Trail	NE corner	5
Riverside	D 11 W 0 I 1 177 17	NE	+_
Woodlands of	Rapids Way & Inland Trail	NE corner	5
Riverside		GT.	
Woodlands of	Whitewater Pass & River Run Trail	SE corner	5

Riverside			
Wyndemere	Reed Rd and Wyndemere Lane		5
Wyndemere	St. Joe Center Rd and Sawmill Woods		5
•	Fernwood Ave & Foresthill Ave. (Shears		5
	to You)		
	Radio Shop (Coliseum) 2 barrels		5
	1141 DeGroff		6
	2520 Ellen Avenue		6
	Pape & Sherman Blvd.		6
Maysville Heights	Laverne Ave & Nevada Ave (across from		7
	FW Christian School)		
North Anthony	Kensington Blvd at E. State Blvd.	southside	7
Area			
Blackhawk	Lahmeyer Rd and Antebellum Blvd.	SE corner	8
Blackhawk	Pawawna & Maplecrest	NW corner	8
Bohde Grove	Maplecrest & Ranger Trail		8
Cambridge Oaks	Charsercrest and Lahmeyer	SW corner	8
Cambridge Oaks	Nottingham Dr and Trier Rd	NW corner	8
Camelot Comm	Knightway Dr & Louden	NE corner	8
Camelot Comm	Knightway Dr & Trier	NW corner	8
Countrybrook	Maysville Rd & Country Park	NW corner	8
Countryside	Lahmeyer &Countryview		8
Estate	, ,		
Countryside	Trier & Temberton Way		8
Estate			
Glenwood Park	Dalewood Dr & Chancellor	SW corner	8
Glenwood Park	Devon & Vance	SE corner	8
Glenwood Park	Elwood & Fairlawn Pass		8
Glenwood Park	Inwood Dr & Vance Ave	NW corner	8
Glenwood Park	Woodstock & Reed	SE corner	8
Lakes of	Bayside Drive and Buckhurst Run		8
Buckingham			
Lakes of	Millhollow and Old Pond Cove		8
Buckingham			
Lakes of	Port Royal and Buckhurst Run		8
Buckingham			
Lakes of	Port Royal, Millhollow, Old Pond Cove		8
Buckingham	fill only		
Maplewood Park	Maplecrest & Birchdale	M.Gardenside	8
Maplewood Park	Maplecrest & Birchdale	M.Parkside	8
Maplewood Park	Maplecrest & Glenview		8
Maplewood Park	Maplecrest & Midfield		8
Maplewood Park	Stellhorn & Parkwood Dr		8
Maplewood Park	Trier & Fernbank		8

Oakhurst Park	Montavilla & Oakhurst Drive		8
Civic Oakhurst Park	Oalshungt & Stallhaum	SW corner	8
Civic	Oakhurst & Stellhorn	Sw corner	ð
Oakhurst Park	Trier & Oakhurst	NW corner	8
Civic	The a Cakhurst	1444 COLLICI	
Oakhurst Park	Trier & Wallen Run	NW Corner	8
Civic		11111 0011101	
Oakhurst Park	Walden Run and Lionel Drive		8
Civic			
Park Forest	5300 Stellhorn Rd.		8
Park Forest	Hedwig & Trier		8
Park Forest	Meridith & Stellhorn Rd		8
Parkstate East	Goeglein Rd and Wyoming Pass		8
Parkstate East	Goeglein Road and Oklahoma Trail		8
Parkstate East	Goeglein Road and Parkstate		8
Ranchwood	Captiva & Trier		8
Ranchwood	Trier & Evergreen		8
Ranchwood	Trier & Wyandotte		8
Stillwood	Stillwood & Stellhorn Rd		8
Association			
Village of	Buckhurst Run & Port Royal		8
Buckingham			
Village of	State St & Buckhurst Run	main entrance	8
Buckingham			
Caribe Colony	Lake Ave & Old Maysville Rd	SE corner	9
Caribe Colony	Lake Ave & Reed	SE corner	9
Caribe Colony	Old Maysville & Caribe Blvd	SE corner	9
Kensington Downs	Kerrigan Way @ Red Clover		9
Kensington Downs	Kerrigans Way & Ascher Drive		9
Kensington Downs	Maysville Road and Wellshire Blvd	NW corner	9
Kensington Downs	Oxford Ct & Welshire Blvd.		9
Kensington Downs	Welshire Blvd & Bent Willow (West side)	SE corner	9
Kensington Downs	Welshire Blvd & Kerrigan's Way (East side)	NE corner	9
Kensington Downs	Asher & Greythorn		9
East	Asiici & Gitytiidiii		
Kensington Downs	Asher & Long		9
East	Table to Hong		
Kensington Downs	Grand Forest Ct & Greythorn		9
East			
Kensington Downs	Greythorn (left side by electrical tower		9
East	before Startling Way Ct.)		<u> </u>
Kern Valley	Maysville Rd & Kern Valley Dr	NE corner	9
Meadow			

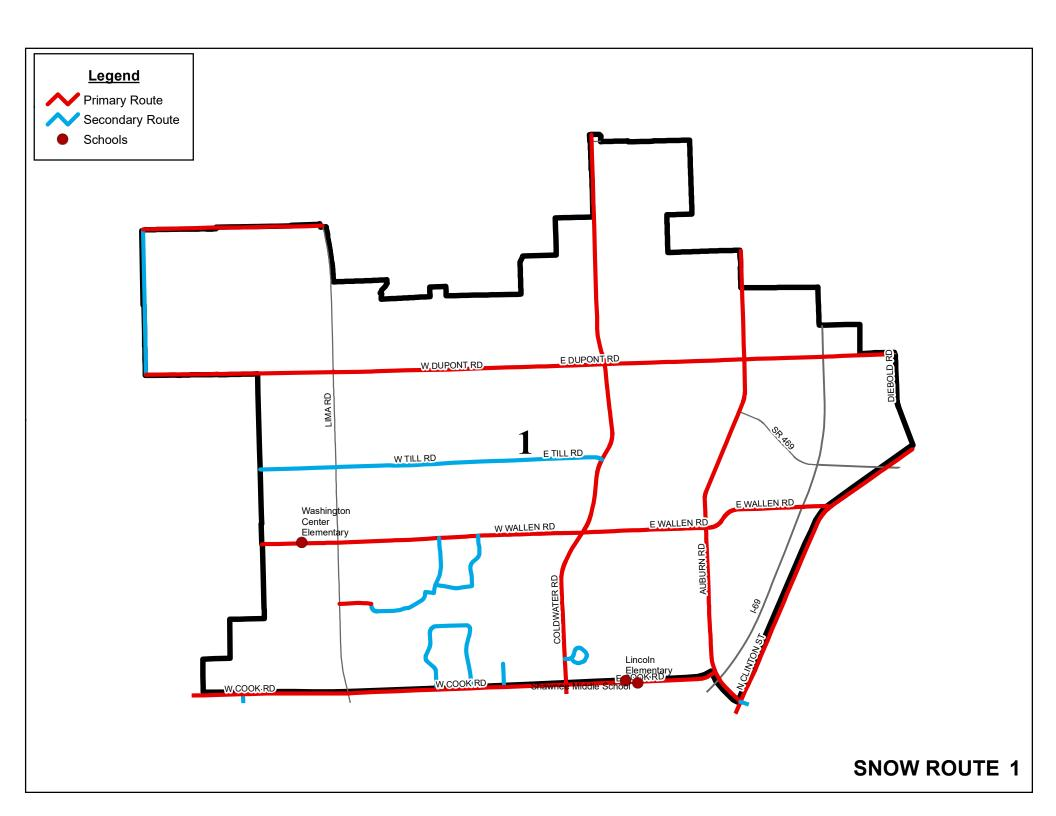
Kern Valley	Maysville Rd & Valley Meadows Dr	NE corner	9
Meadow	, ,		
Lake Forest	Maysville Rd & Lake Forest	SW corner	9
Comm			
Lake Forest	Monarck & Benham	SW corner	9
Comm			
Lofton Woods	Cordava & Duprey	two barrels	9
Lofton Woods	Countess & Duprey		9
Lofton Woods	Duprey & Highgate	two barrels	9
Lofton Woods	Duprey & Landover	two barrels	9
Lofton Woods	Kerrigan & Wellshire Blvd		9
Lofton Woods	Lofton Way & Countess		9
Lofton Woods	Lofton Way & Lake Ave		9
Lofton Woods	Lofton Way & Randford Place		9
Lofton Woods	Monarch & Duprey		9
Lofton Woods	Monarch & Grandure		9
Shannonside	Bruick and Carlow Ct		9
Shannonside	Bruick and Connaught		9
Shannonside	Maysville & Tipperary		9
Statewood Park	Berkley Ave & Forest Ave		9
Statewood Park	Dawn and Delaware		9
Statewood Park	Forest Ave to Reed Rd		9
Statewood Park	Nevada & Berkley	NW corner	9
Statewood Park	Reed Rd and Nevada		9
Statewood Park	State & Berkley	SE corner	9
Statewood Park	Swayne to E. State Blvd		9
Valley Park Forest	Maplecrest & Monarch Dr	NW corner	9
Valley Park Forest	Monarch & Benham Dr	SW corner	9
	Majestic & Monarch		9
	Newland Place		9

Salt Barrels - SOUTH			
LOCATION	ADDRESS	PLACEMENT	ROUTE #
Fire Station 1	E. Main Street 419		0
Fire Station 2	Taylor Street 2023		0
Fire Station 5	Bluffton Road 5801		0
Fire Station 7	Lindenwood Ave 1622		0
Fire Station 9	Pontiac Street E 2530		0
Fire Station 11	Rudisill Blvd. E 405		0
Fire Station 12	Anthony Blvd. S 6901		0
Fire Station 17	Getz Road 1910		0
Fire Station 18	Liberty Mills and Homestead Rd		0
Fire Station 19	Scott Rd and Covington		0
	Clubview & Engle (KLH CarBuy)		10
Salvation Army	427 W. Washington Blvd.		11
Wayne Town	Columbia Ave & Superior St.		11
Trustee Off	-		
Wayne Town	Lafayette St/Spy Run Barr St	2 barrels	11
Trustee Off			
Wayne Town	Superior St and Barr St.	front entrance	11
Trustee Off	Comment I and District I af		12
Hopewell Pointe Community	Community Lane Drive (back of		13
Hopewell Pointe	Property Reservation Dr and Community Lane		13
Community	Reservation Dr and Community Lane		
•	Broadripple & Orchard Lane		13
	Engle Rd & Arrow Dr		13
	Kilbourn and Rurode Lane	NW corner	13
	Kilbourn s/o Lower Huntington Rd	east side	13
Broad River	Huestis & Thompson		14
Creighton Homes	Fox & Home		14
Creighton Homes	Guilford & Fox	NE corner	14
Creighton Homes	Huestis & Fox	NW corner	14
Creighton Homes	Indiana & Grace	SW corner	14
Creighton Homes	Indiana & Home		14
Creighton Homes	Pierce & S. Wayne	NE corner	14
	1600 S. Calhoun Grand 100 (St.		14
	Vincent DePaul)		
	307 E. Murray Street		14
	Hale and Brooklyn (St. Joseph Church)	NE corner	14
	Belmont St and Smith St.		15

	Hamison P. Lowingt		15
	Harrison & Lexington	Islam J	15 15
	Harrison (3900 block) at Rudisill	Island	
D . IIII	Hoagland & N. Cornell	GE.	15
Branning Hills	Alwood & Tillman Rd	SE corner	16
Branning Hills	Hessen Cassel & Linden	NW corner	16
Colonial Heritage	Heritage Dr	NE	16
Colonial Heritage	Heritage Dr @ Cloverbrook Dr.	NE	16
Colonial Heritage	Larkwood Lane	NE	16
Colonial Heritage	Monogene Dr and Cloverbrook	NE	16
Colonial Heritage	Sherrill and Darius Ct		16
Colonial Heritage	Yorkshire Dr @ Beatrice Dr		16
Continental Park	Frosch Dr and Hessen Cassel Rd.		16
Continental Park	Paulding Rd and Arlene Ave		16
Continental Park	Paulding Rd and Waycross Dr		16
Eastland Gardens	Autumn View & Tillman Rd		16
Eastland Gardens	Oakwood & Hessen Cassel		16
Eastland Gardens	Tillman Rd & LaMar		16
Mount Vernon Park	Bowser & Paulding		16
Mount Vernon Park	Broadripple		16
Mount Vernon Park	Pettit & Smith		16
Mount Vernon Park	Winter & Fairfax		16
Mount Vernon Park	Winter & Paulding		16
Salvation Army	102 E. Pettit Ave		16
Trier Ridge Park	Hessen Cassel Rd & Debeny Dr	SE corner	16
Trier Ridge Park	Tillman Rd & Gathings Dr	SW corner	16
	Plaza & Capitol		16
Abbey Villas	Montclair @ Glen Gelder		17
Abbey Villas	S. Hadley & Montclair	2 barrels	17
Abbey Villas	Tatorsholl Circle @ Tatorsholl Court		17
Abbey Villas	Tattersholl Court 800	2 barrels	17
Breconshire	Breconshire & Briar Fence	SW corner	17
Candlelite Park	Candlewick Dr & Covington Rd	NW corner	17
Deerfield Estates	Illinois Rd/State Rd 14 & Caribou		17
Deerfield Estates	Illinois Rd/State Rd 14 & Stag		17
Inverness Hills	Hadley Rd and Inverness Dr		17
Whispering	Illinois Rd/State Rd 14 & Autumn	NW corner	17
Meadows	Ridge Lane		
Aboite Meadows	Aboite Center Rd & East Saddle		18
Aboite Meadows	Aboite Center Rd & Turf Lane		18
Aboite Meadows	Saddle Drive and Carriage Lane	SW corner	18
Aspen Village	Aboite Center Rd & Live Oak Blvd.		18

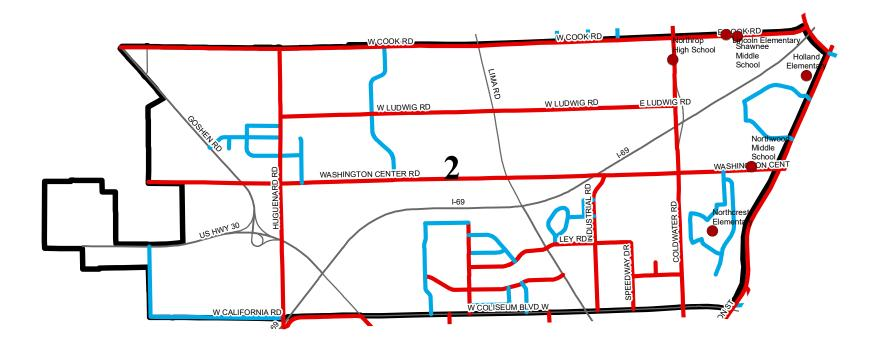
Aspen Village	Aboite Center Road & Aboite Lake Drive		18
Barrington Lake Estates	Hopkinton Dr. and Liberty Mills Rd		18
Copper Hill	Copper Hill Run and Timbermill	west side	18
Copper Hill	Dunmore & Copper Hill Run		18
Copper Hill	Settlement Creek Run & Dunmore		18
Copper Hill	Timbermill & Enfield Cove		18
Coves of West Lakes	Homestead Rd and N. Westlakes Drive		18
Eagle Creek	Eagle Creek Dr and Liberty Mills Rd		18
Forest Ridge Estates	Kingswood Blvd & US 24	Entrance	18
Glens of Liberty Mills	Liberty Mills Rd and Tomahawk Trail	Association exit	18
Hamlets of Woodland Ridge	West Jefferson & Camberwell Dr.	in center	18
Hamlets of Woodland Ridge	West Jefferson & Hamlets Blvd.	in center	18
Haverhill of Coventry	Crystal Spring Drive and Winterfield Run	eastside	18
Lakes of Liberty Mills	Aurora Place and Kelsey Dr.		18
Lakes of Liberty Mills	Aurora Place and Middle Grove	northside	18
Lakes of Liberty Mills	Chase Creek Run and Middle Grove	eastside	18
Lakes of Liberty Mills	Liberty Mills and Middle Grove	eastside	18
Parkway Hills Community	Parkway Drive - 75' s/o Rosedale Dr		18
Parkway Hills Community	Rosedale Drive - 50' s/o Liberty Mills Rd		18
Winterfield	Winterfield Run & Crystal Spring Dr.		18
Winterfield	Winterfield Run & Summerworth Run	NE corner	18
Woodlands of Liberty Mills	Liberty Mills Rd & Hemingway Run	NE corner	18

SNOW ROUTE MAPS

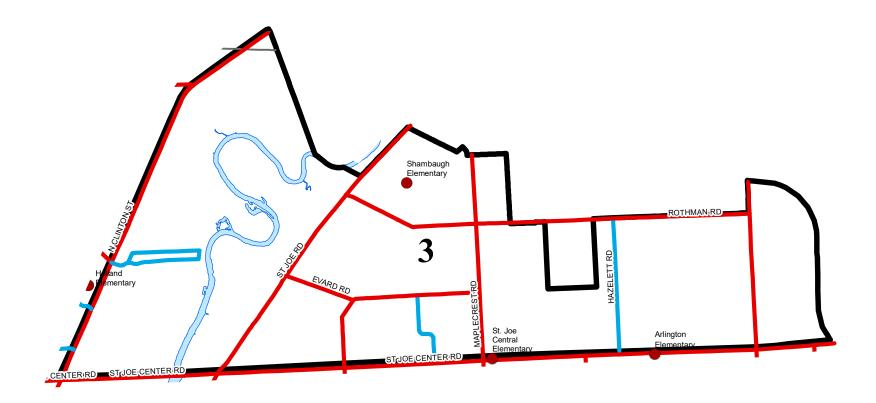




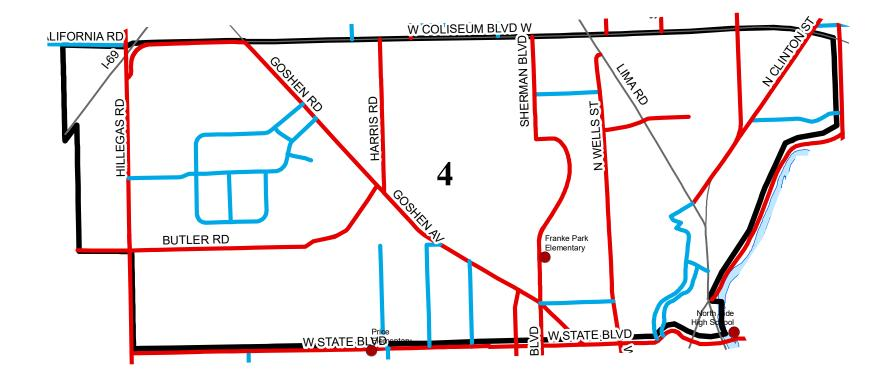
Schools



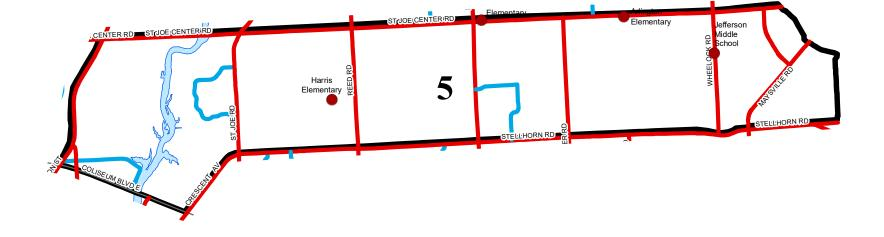


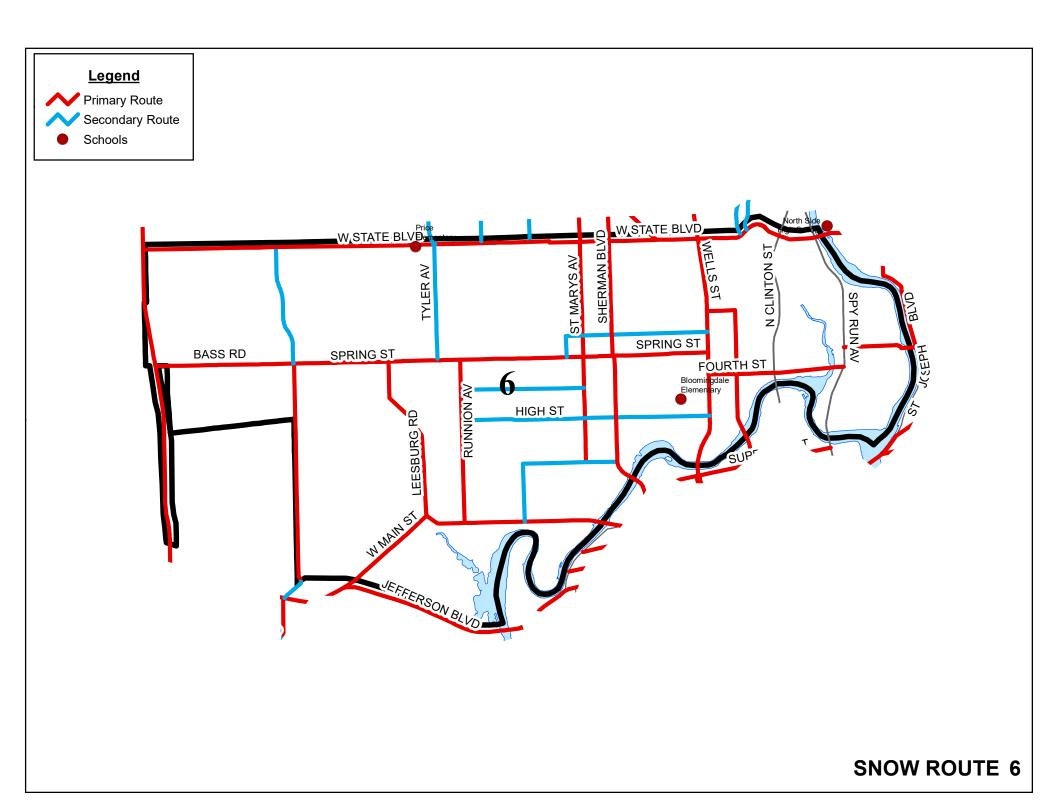


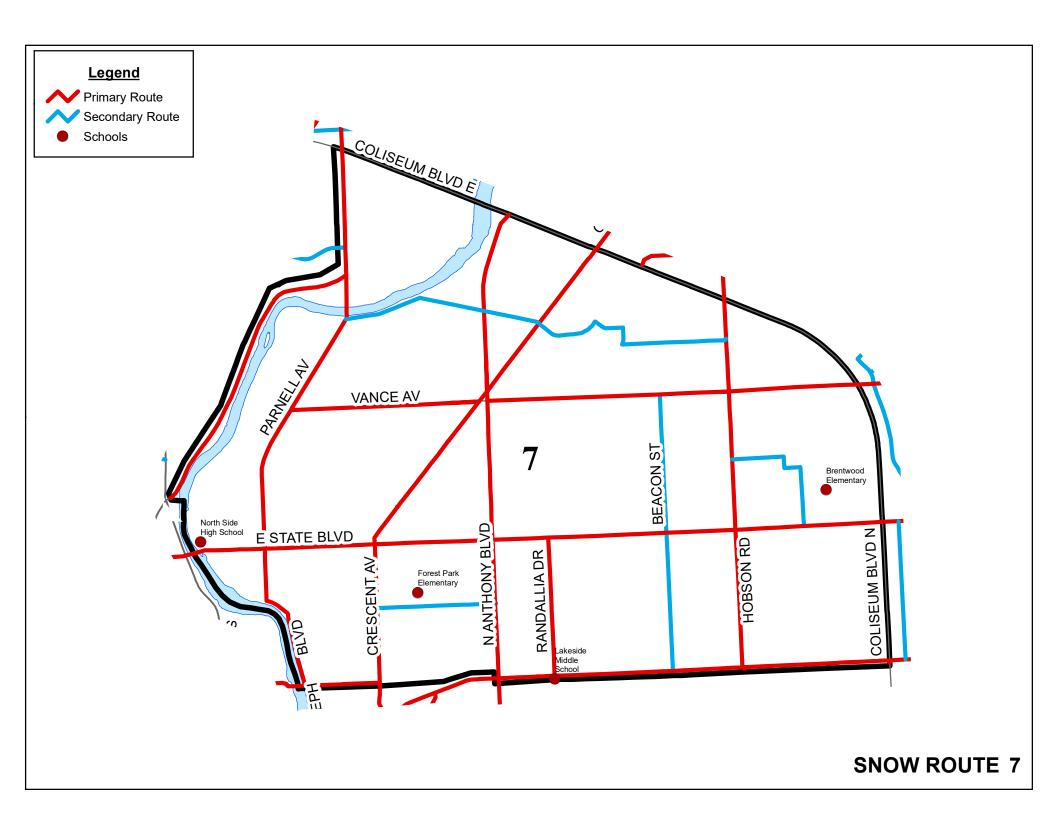










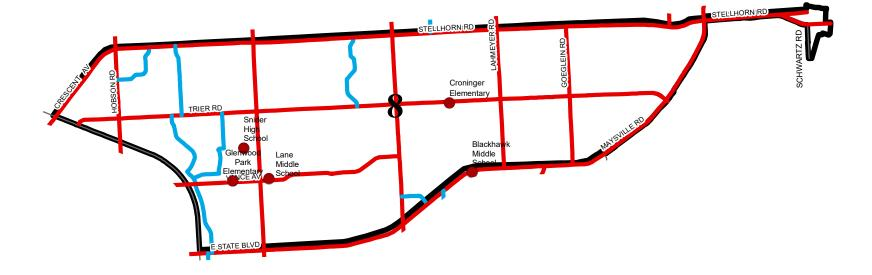


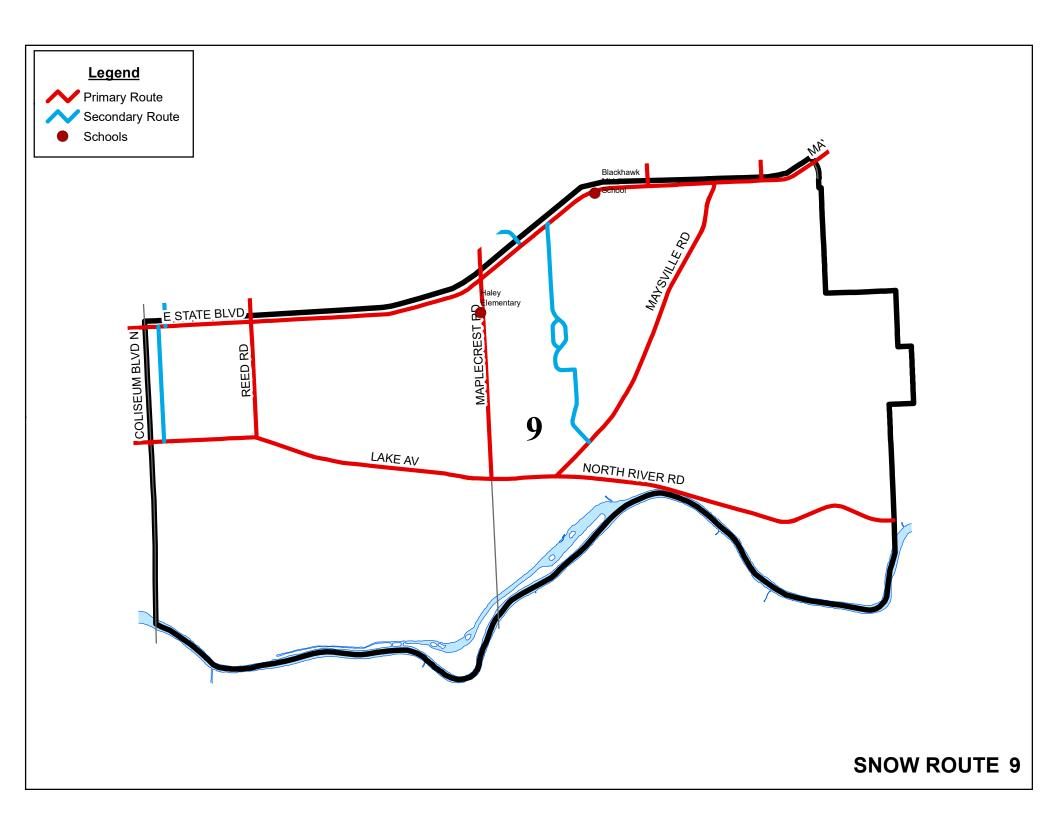


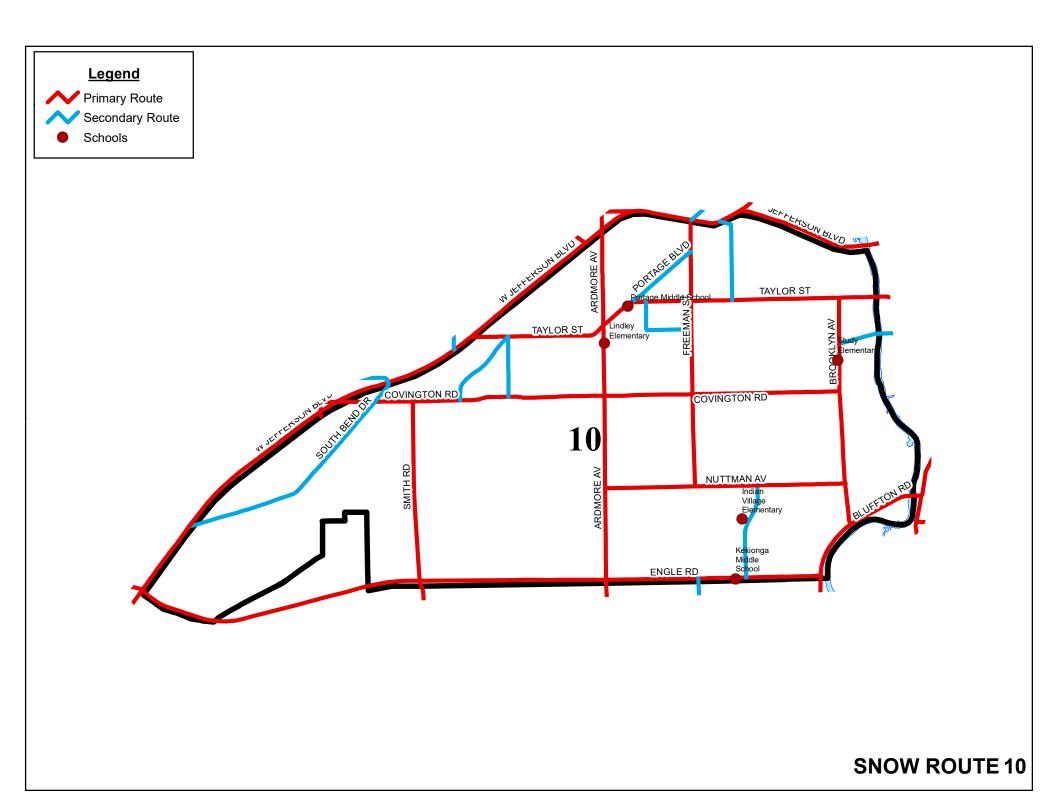
Primary Route

Secondary Route

Schools









Primary Route

Secondary Route

Schools

